Journal of Scientific and Engineering Research, 2017, 4(4):230-238



**Research Article** 

ISSN: 2394-2630 CODEN(USA): JSERBR

# Paleoenvironmental Analysis of Sediments in Well Z, Offshore Niger delta, Southern Nigeria

## Asadu AN, Chinemelu SE

Department of Earth Sciences, Federal University of Petroleum Resources, Effurun, Delta State, Nigeria

Abstract This research was carried out on ditch cutting rock samples from an EXXONMOBIL exploratory well Z, located in offshore Niger delta and was aimed at the integration of lithostratigraphic and palynostratigraphic results for the purpose of interpretation of the depositional environment of the sediments. Palynological analysis revealed well preserved ecological groups of palynomorphs (dinoflagellate cysts, pollen and spores, archritarchs and foraminiferal test linings). Abundance and diversity plots of these ecological groups of palynomorphs were used as paleoenvironmental models supplemented with the lithological and textural characteristics of the rock samples. Three environmental zones were recognised. The coastal plain, the neritic and deep marine setting (open ocean). The coastal environment was interpreted for the very thin shale intercalation on thickly bedded, rounded to sub- rounded coarse grained, poorly sorted pebbly sandstones that are conglomeritic at the top with scattered mica flakes, shells and shell fragments; rare to non occurrence of marine Microplankton representing the Benin formation. While the shallow marine (neritic) setting was interpreted for the coarse to medium grained sand, silty shale and fine grained sand intercalations with shells and shell fragments and scattered mica flakes of the main paralic Agbada formation. the open ocean setting was interpreted for the thick, dark(organic rich) marine shales with inter beds of medium to coarse grained, rounded to sub rounded, moderately to well sorted sandstone and siltstones at the base with grey shales and sandy shales alternating with medium to coarse grained sand more paralic at the top representing the lower Agbada formation. The paleo shelf edge was recognised at 4800 ft depth.

Keywords environment, palynomorphs, dinoflagellate cysts, ecology, marine

## Introduction

Palynology provides useful information in paleoenvironmental reconstruction. Analysis revealed well preserved ecological groups of palynomorphs (dinoflagellate cysts, pollen and spores, archritarchs and foraminiferal test linings) utilised for the purpose of environmental interpretation. This research was carried out on ditch cutting rock samples from an EXXONMOBIL exploratory well Z, located in offshore Niger delta (figure 1). The study was aimed at the integration of lithostratigraphic and palynostratigraphic results for the interpretation of the depositional environments of the sediments. The abundance and diversity plots of ecological groups of palynomorphs which include Rhizophora pollen *Zonocostites ramona*, angiosperm and fungal spores, total. Microplankton abundance, dinocyst abundance and gonyaulacacean ratio were used as paleoenvironmental models. The textural analysis of rock samples was also made by viewing these samples under the microscope with a grain size comparator in order to identify the different rock types penetrated by the wells and its variability within succession. The ratio of the marine to terrestrial palynomorphs (Microplankton ratio) gives clue to the paleowater depth. These marine palynomorphs include dinocyst, Architarch and foraminiferal test lining and varies from 100% in total marine setting to zero in non -

marine (Terrestrial) environment. The percentage microplankton per total palynomorph count also permits the recognition of transgressive and regressive phases of sea level cycle useful in identification of sedimentation cycles. During transgression, there is a relative increase in the population of the microplankton but decrease to a minimum during regressive phase.

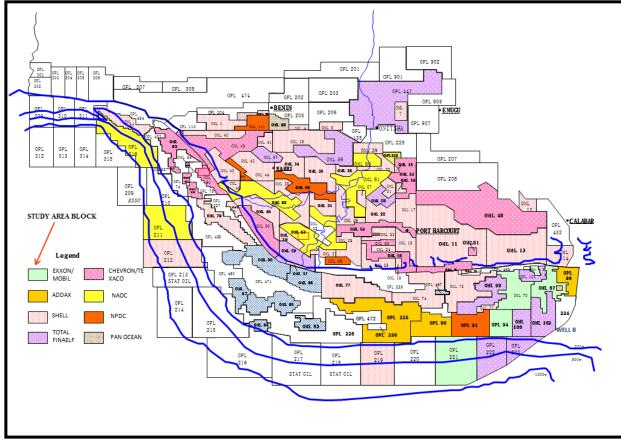


Figure 1: Niger Delta oil mining lease (OML) map showing location of the study area block

Gonyaulacoid dinoflagellate cysts are known to inhabit deeper water environment while the peridinoids are found to concentrate in shallow water. A parameter known as gonyaulacacean ratio which is the ratio of gonyaulacacean cysts to peridinacean cysts [1-2] was also used as a measure of openness of the marine environment. The higher the ratio, the more open the marine environment. Other groups of palynomorphs such as *Impagidinium species* known to concentrate in specific environments [1] were also employed in the paleoenvironmental analysis. The mega fossil and associated accessory mineral content of the sediments were also considered within the limit of the available data. Selley (1985) [3] has shown that although Shell fragments which are common constituent of many sands are derived from fresh water organisms, the preservation potential of these calcareous particles in many continental sedments is, however, probably limited, due to leaching by acidic meteoric waters. The presence of shell material, therefore, most likely indicates a marine depositional setting. He also used detrital mica flakes to diagnose depositional environments. Flakes of mica tend to be winnowed out of high energy environments by turbulence and strong currents and carried away to be deposited in lower energy environments. Micaceous sands therefore tend to be absent from well-winnowed environments like barrier islands, shallow shelf bars, and aeolian dunes. Settings in which micaceous sands characteristically occur include outer delta slopes, outer shelf, and submarine channels and fans.

## Niger delta Stratigraphy

The Tertiary Niger delta complex is divided into three formations, representing prograding depositional facies that are distinguished mostly on the basis of sand-shale ratios. They are the Akata, Agbada and Benin Formations. The type sections of these formations have been reviewed as described in Short and Stäuble (1967)

[4] and summarized in a variety of papers [5-7]. The Akata Formation which underlies the entire delta is composed of thick shale sequences (potential source rock), turbidite sand (potential reservoirs in deep water), and minor amounts of clay and silt. It is of marine origin and formed during Lowstand when terrestrial organic matter and clays were transported to deep water areas characterized by low energy conditions and oxygen deficiency. Turbidity currents likely deposited deep sea fan sands within the upper Akata Formation during development of the delta. This formation is characteristically over pressured and range in age from the Paleocene to Recent.

The overlying Agbada Formation consists of paralic siliciclastic sequences over 3700 meters thick and represents the actual deltaic portion of the sequence. The clastics accumulated in delta-front, delta-topsets, and fluvial-deltaic environments. In the lower Agbada Formation, shale and sandstone beds were deposited in equal proportions, however, the upper portion is mostly sand with only minor shale interbeds. This formation is the major petroleum bearing unit and deposition started in the Eocene and continues into the recent. The Agbada Formation is overlain by the third formation, the Benin Formation, a continental latest Eocene to Recent deposit of alluvial and upper coastal plain sands that are up to 2000 m thick. This is the freshwater bearing formation in the Niger delta (figure 2).

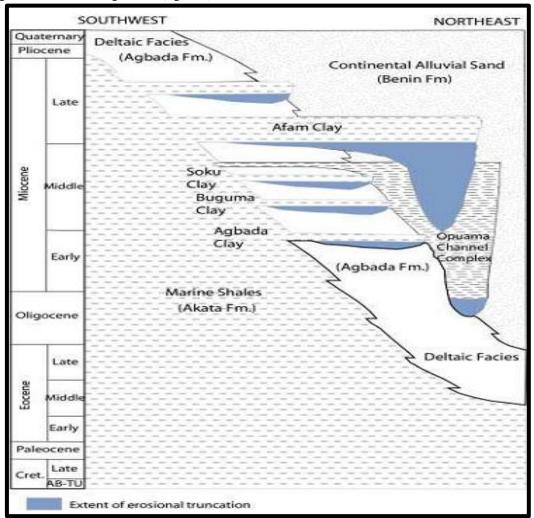


Figure 2: Stratigraphic column showing formations of the Niger delta (modified from Doust and Omatsola, 1990 [6] and Tuttle et al., 1999 [8]).

	_	GAMMA	LITHOLOGY	
	FORMATION	RAY(API)	LINOLOGY	LITHOSTRATIGRAPHY
	AAT I		LITHOLOGY SHALL MANDTONE	
AGE	0 N N	DEPTH (FT) GAMMA RAY		
Ā	<b>L</b>	0 100	<u> </u>	
Ξ		400		
GE		800		
PLIOCENE		1200		medium - coarse grained, sub rounded to rounded sandstone with mica flakes intercalating with thin shaly sand with mica
Id				flakes capped with sub angular - sub rounded quartz
		1600		pebble conglomerate and pebbly sandstone
UPPER MIOCENE	E	2000		
	BENIN	2400		
	Г <sup>н</sup>			medium - coarse grained, sub rounded to rounded
		2800		sandstone with mica flakes intercalating with thin shaly sand with mica flakes.
		3200		
		3600		fossilferous grey sandy shale with shells and shell
	AGBADA			fragments intercalating with medium - coarse grained
Idd	BA	4000		, sub rounded to rounded sandstone with scattered mica flakes
Þ	¥	4400		mica nakes
	g	4800	1 <b>= 1</b>	Alternating thin, very coarse -medium grained and silty
	UPPER	D		sandstone and grey shale beds
	Þ	E 5200		with scattered mica flakes.
		т 5600		
	AGBADA	H 6000	🚍 🌫	medium - coarse grained, sub - rounded to rounded shaly
		F T 6400		sandstone grey sandy shale with thin intercalations of medium
		<u> </u>		grained shaly sandstone with mica flakes
E		6800 -	🔤 - 🦳	medium - coarse grained, sub - rounded to rounded shaly sandstone
MIOCENE		7200		
		7600		grey sandy shale with thin intercalations of medium grained silty sandstone
		7600		gramed sity satustone
LOWER	<u>~</u>	8000		medium - coarse grained, sub - rounded to rounded
Mo	LOWER	8400 -		shaly sandstone alternating with grey shale
Ч	D I	8800		anav shala
1		8800		grey shale
		9200 -		coarse, subrounded moderately sorted sandstone
		9600 -		black shale
NE		10000		medium - coarse grained . sub - rounded to rounded
CE		10000		moderately sorted sandstone
GO		10400 -		black shale with thin medium - coarse grained , sub -
OLIGOCENE		10800 -		rounded to rounded moderately well sorted sandstone
0				

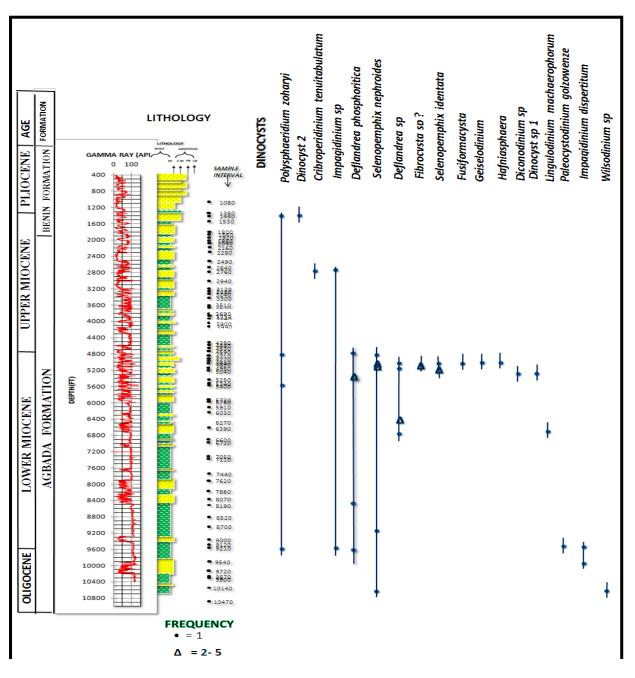


Figure 4: dinoflagellate cyst range chart of well Z

## **Results and Discussions**

The paleobathymetric profile consist of environments ranging from fluvial (coastal plain) facies through neritic to open marine environments. The result of the paleoenvironmental analysis is shown in Figure 5 while the lithostratigraphy is shown in figure 3. The paleoenvironmental interpretation is based on the abundance and diversity of certain ecological groups of palynomorphs and lithological characteristics of the sediments.

## **Coastal Plain Setting**

This environment is interpreted for paleoenvironmental zone which covers from 10470 to 4800ft of well Z. The

lithological characteristics of the this zone include shale intercalation on thickly bedded, rounded to subrounded coarse grained, poorly sorted pebbly sandstones that are conglomeritic at the top with scattered mica

flakes, shells and shell fragments; rare to non occurrence of marine Microplankton represented by few acritachs, Journal of Scientific and Engineering Research foraminiferal test lining, and dinoflagellate cysts such as *Polyspaeridium zoharyi*, *Lingulodinium machaerophorum* and *Spiniferites* species; high relative abundance of mangrove pollen, *Zonocostites ramonae*, *Verrutricolporites rotundiporis, and Pachydermites diederixi* with abundant fungal spore, fresh water algae Botryococcus brunni and minimal record of *Monoporites annulatus* indicating wet climate (Plate 1). The mangrove pollen, *Zonocostites ramonae* constitutes 95 to 98% of the total miospores in the samples indicating a coastal plain environment for the sediments. *Z. ramonae* is a distinctive pollen type found in extant genera of mangroves notably Rhizophora [9]. Rhizophora shows its optimal development in an unconsolidated clayey to sandy soils in coastal and shallow marine environment. Its quantitative distribution therefore, makes it a useful species for environment so the high abundance of fungal spore at this interval is also diagnostic to this paleoenvironment.




Figure 5: summary of paleoenvironmental analysis of well Z



#### Neritic (shallow marine) Environment


This setting covers from 4800 to 2800 ft. The neritic setting is a subdivision of shallow marine environment. The characterstics of this interval diagnostic of this environments include: coarse to medium grained sand, silty shale and fine grained sand intercalations with shells and shell fragments and scattered mica flakes. The presence of shell material and detrital mica indicates a shallow marine depositional setting for the sediments [3]. The dinoflagellate cyst assemblage is dominated by peridinacean cysts which has less floatation mechanism and consequently inhabit shallow waters. They include *Deflandrea phosphoritica, Cribroperidinium tennuitabulatum* and *species of selenopemphix* which dominate the assemblage with few gonyaulacoids as *Cordosphseridium fibrospinosum* and *Homotryblium tennuispinosum*. The range chart is shown in figure 4. The peaks of the ecological groups of palynomorphs (*Zonocostites ramonae, Monoporites annulatus*, fungal spore, and miospore abundance) also correspond with the times of marine transgression. There is a remarkable record of Cretaceous and older palynomorphs. This is an evidence of reworking of older sediments into this depositional environment. Examples of the reworked dinoflagellate cysts *Tubiosphaera filosa, Geiselodinium geisetalense, Fusiformacysta salasii* and *Dinogymnium euclaensis*, while the reworked miospores are represented by *Longapertites vaneendenburg* iand *Retidiporites magdalenensis*.

#### **Open (deep marine) Setting**

This is interpreted for the environmental zone which range from 10470 to 4800ft of well Z. This interpretation follows the recognition of the paleo shelf edge at 4800 ft. The deduction was made from the high gonyaulacacean ratio recorded at this interval. Although there was general paucity of dinoflagellate cyst, the assemlage at 4800 ft is dominated by gonyaulacacean cyst giving rise to high gonyaulacacean ratio (figure 5). Harland 1983, used the high relative abundance of gonyaulacacean ratio to recognise the shelf edge in the wood hole, The Lithological characteristics of the sediments include, thick, dark(organic rich) marine shales with inter beds of medium to coarse grained, rounded to sub rounded, moderately to well sorted sandstone and siltstones at the base with grey shales and sandy shales alternating with medium to coarse grained sand more paralic at the top. It is generally observed throughout the rock sequence that the palynomorph abundance peaks (Zonocostites ramonae, Monoporites annulatus, spore abundance, total miospores etc) not only responded to ecological changes but also followed the deposition of the shales therefore, proxies to transgression. The abundace and diversity of palynomorphs responds to transgression and regression of sealevel. This interval witnessed a major fall in relative sea level as evidenced in the rare distribution of dinoflagellate cysts species, the occurrence of reworked pre - Cretaceous to Paleocene palynomorphs such as Canningia recticularis, Gotchtodinium simplex, Triorites africaensis, longapertites marginatus, etc. indicating reworking of these older materials into the basin and the co- occurrence of shallow marine dinoflagellate cysts with species of *selenopemphix* dominating the assemblage. However, the occurrence of Impagidinium dispertitium at this interval in both wells indicate open ocean for the sediments (Harland, 1983). Species of Impagidinium dominates the insitu dinoflagellate cyst assemblage. The rare occurrence of Zonocostites ramonae also suggests environment far from the shore.

**Summary/conclusion:** The integration of palynological results and sedimentological information revealed paleoenvironment ranging from coastal plain from 2800 ft to the top of the studied well characterised by very thin shale intercalation on thickly bedded, rounded to sub- rounded coarse grained, poorly sorted pebbly sandstones that are conglomeritic at the top with scattered mica flakes, shells and shell fragments with rare to non occurrence of marine Microplankton; Shallow marine from 2800 ft to 4800 ft characterised by coarse to medium grained sand, silty shale and fine grained sand intercalations with shells and shell fragments and scattered mica flakes while the thick, dark(organic rich) marine shales with inter beds of medium to coarse grained, rounded to sub rounded, moderately to well sorted sandstone and siltstones ranging from 4800 ft to 10470 ft was interpreted as open (deep marine) setting. The first downhole high relative abundance of dinoflagellate cyst was used to recognise the paleo shelf edge (200 meters depth of water) at 4800 ft.





Journal of Scientific and Engineering Research

PLATE 1				
N0	NAMES			
1	Batiacasphaera compta			
2	Canningia reticulata			
3	Geiselodinium geiseltanense			
4	Polysphaeridium zoharyi			
5	lingulodinium machaerophorum			
6	Fusiformacysta salasii			
7	Cribroperidinium tenuitabulatum			
8	Cribroperidinium tenuitabulatum			
9	Zonocostites ramonae			
10	Zonocostites ramonae			
11	Zonocostites ramonae			
12	Zonocostites ramonae			
13	Verrutriculporites rotundiporis			
14	Verrutriculporites rotundiporis			
15	Beskipolis elegans			
16	Pachydermites diederixi			
17	Pachydermites diederixi			
18	Foraminiferal test lining			
19	Fungal spore			
20	Fungal spore			
21	Retibrevitriculpites protrudens			

#### References

- [1]. Harland, R., 1983. Distribution maps of recent dinoflagellate cysts in bottom sediments from the North Atlantic Ocean adjacent Seas. Palaeontology 26 321-387.
- [2]. Asadu, A. N and Lucas, F.A., 2013. Microfloral Signals and Paleoenvironmental Reconstruction of Cretaceous- Tertiary Sediments in Benin-1 well, OPL 204, Benin flank, Southern Nigeria. Journal of Applied Science. 31: 131-146.
- [3]. Selley R. C., 1985. Ancient Sedimentary Environments Cornell University Press, Ithaca, N.Y., Third Edition, 317 pp.
- [4]. Short, K. C., and Stauble, A.J., 1967. Outline of geology of Niger Delta: American Association of Petroleum Geologists Bulletin, v. 51, p. 761-779.
- [5]. Avbovbo, A. A. (1978). Tertiary Lithostratigraphy of Niger Delta: GEOLOGIC NOTES. AAPG Bulletin, 62(2), 295-300.
- [6]. Doust, B., and Omatsola, E., 1990. Niger Delta, *in*, Edwards, J. D., and Santogrossi, P. A., eds., Divergent/passive Margin Basins., AAPG Memoir 48: Tulsa, American Association of Petroleum Geologists. p. 239-248.
- [7]. Kulke, H., 1995.Nigeria, *in*, Kulke.H., ed., Regional Petroleum Geology of the World. Part II: Africa, America, Australia and Antarctica: Berlin, Gebriider Borntraeger, P. 143172.
- [8]. Tuttle, M.L., Brownfield, M.E. and Charpentier, R., 2004.Tertiary Niger Delta (AkataAgbada) Petroleum System (No. 701901), Niger Delta Province, Nigeria, Cameroon, and Equatorial Guinea, Africa
- [9]. Germeraad, J. B., Bopping, C. A. and Muller, J., 1968. Palynology of Tertiary Sediments from Tropical areas. Rev. Paleobotan. Palynol., V. 6, P. 189 - 348.

